

County of Santa Cruz Health Services Agency Environmental Health Division

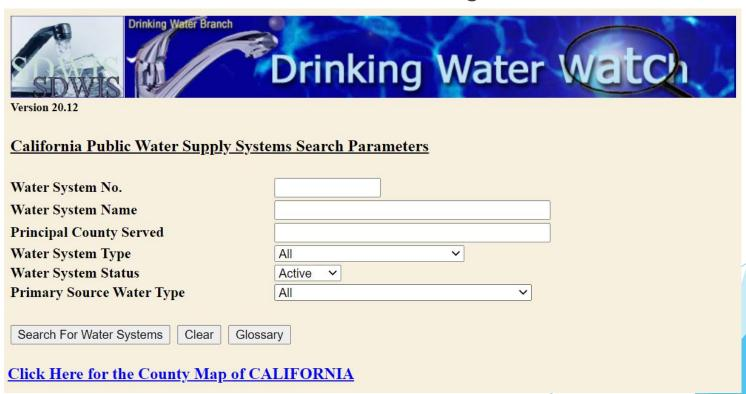
https://www.scceh.org/

Drinking Water Watch Workshop

Drinking Water Watch Portal:

https://sdwis.waterboards.ca.gov/PDWW/

or search for "California Drinking Water Watch"



Drinking Water Watch (DWW)- Purposes and Features

- Authoritative data source for public drinking water systems (community, nontransient-noncommunity, or transient noncommunity classifications)
- Accessible to the public as a water system directory
- State-certified drinking water laboratories required by state regulations to upload sample data for public water systems
- Water system details
 - Name, ID (CA4400###), Service Connection, Population, Contact Information, Regulatory Agency
- Facility listing
 - Sources: wells, springs, purchased water/interties
 - Treatment: chlorinators, filtration, ozonation, etc.
 - Distribution system (all plumbing downstream from sources and treatment plants)

Drinking Water Watch (DWW)- Purposes and Features

- Sampling Point Listing
 - Sample locations within each facility (e.g. pre- and post-treatment)
- Violations and Enforcement Actions
- Consumer Confidence Reports (not required to be uploaded)
 - Imported from DRINC/EAR portal
- Lead Service Line Documents (community water systems only)

►Glossary

 Provides definitions for water system terms, including factors that determine water system classifications

Links

PS Code Transition

Water System Details

Water System Facilities

Monitoring Schedules

Monitoring Results

Monitoring Results By Analyte

Lead And Copper Sampling

Violations/Enforcement Actions

Site Visits

Consumer Confidence Reports

Lead Service Line Documents

Return Links

Water System Search

County Map

<u>Glossary</u>

Contact Info

Water System No. : Water System Name : Principal County Served : Status :

Distribution System Classification :

Туре	
Physical	CA4400631-LAS
Location	<u>18</u>
Contact	<u>L(</u>
Administrative	18
Contact	L0

Name	
DISTRICT 05 - MONTEREY	

Annual Opera

Start Month	Start Day	End Month
1	1	12



► Water System Facilities

- Source/treatment/distribution
- ID/Code (3 digits)
- Operator Classification (if applicable)

Water System Facilities

Water System No. : CA4400631 Federal Type: C Water System Name: LAS CUMBRES MUTUAL WATER CO State Type: C Principal County Served: SANTA CRUZ Primary Source : GU Activity Date : 01-29-2015 Α Distribution System Classification: Max Treatment Plant Classification: D2

State Asgn ID No.	Facility Name	Туре	Classification	Activity Status
<u>001</u>	HARMSCO SWTP - EFFLUENT	TP	T2	A
<u>003</u>	WELL 4	WL		A
<u>004</u>	SPRING - SHORT RIDGE	SP		A
<u>005</u>	WELL 1 - STANDBY	WL		A
<u>007</u>	WELL 6	WL		A
<u>008</u>	SPRING - DEER CREEK	SP		A
<u>009</u>	SPRING - KNUTH	SP		A
<u>010</u>	WELL 7	WL		A
<u>011</u>	CLEARWELL DISCHARGE - FLUORIDE BLEND	CW		A
DST	DISTRIBUTION SYSTEM	DS	D2	A

Links

PS Code Transition

Water System Details

Water System Facilities

Monitoring Schedules

- Old Format
- New Format

Monitoring Results

Monitoring Results By Analyte

Lead And Copper Sampling

Violations/Enforcement Actions

Site Visits

Consumer Confidence Reports

Lead Service Line Documents

Return Links

Water System Search

County Map

Glossary

Contact Info

Monitoring Schedules

Old/New Format

Monitoring Schedules for All Sampling Points Except Lead and Copper

Please click on the above link to view schedules of all sampling points (except lead and copper).

Monitoring Schedule for Individual Sampling Points

Please click on a PS Code below to view the monitoring schedule associated with it.

PS Code = Primary Station Code; used by laboratories to upload water quality data

WQM PS Code = (Water System Number)-(Sample Point ID)

CLIP PS Code* = (Water System Number) (Facility ID) (Sampling Point ID)

Click here to bring back the list of sampling points.

Water System Sampling Points Sample Point **WQM PS Codes** CLIP PS Codes* **Facility ID** Sample Point Name Type ID 001 WELL 1 SR 4400664-001 CA4400664 001 001 001 4400664-002 CA4400664 002 002 002 002 TREATMENT PLANT - MANGANESE WS CA4400664 DST 100 100 EP 4400664-100 DST BACTERIOLOGICAL SAMPLING LOCATION CA4400664 DST 801 801 DBP SAMP...** DST DS 4400664-801 Lead and Copper Sample Sites 4400664-LCR CA4400664 DST LCR DST LCR DS

Links

PS Code Transition

Water System Details

Water System Facilities

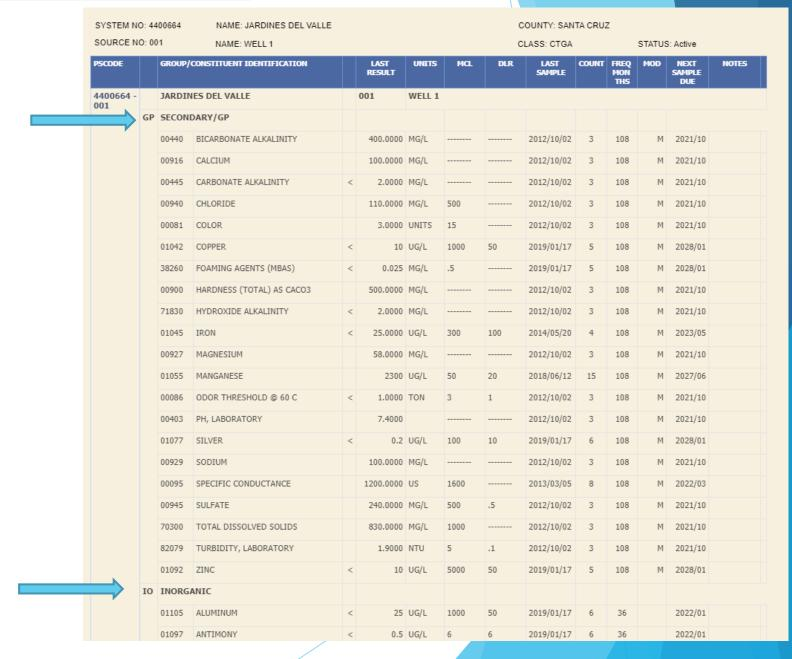
Monitoring Schedules



New Format

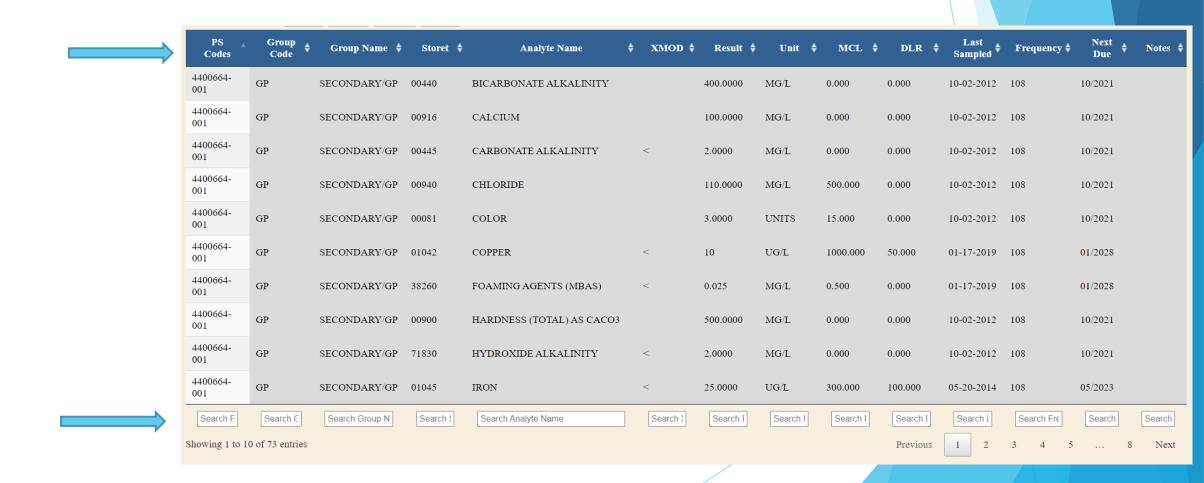
Monitoring Schedules- Old Format

Arranges
 chemicals/constituents to be
 monitored by group



Monitoring Schedules- New Format

- Provide a table which can be rearranged- sort and filter using any column
- Searchable- use text boxes located at the bottom of the table



Water Quality Data

- Currently available:
 - Chemical sampling
 - Inorganics
 - Organics
 - Lead and Copper (distribution sampling- partial data, still under development)
 - Disinfection Byproducts (distribution sampling)
- Not yet available:
 - Bacteria sampling (distribution and source sampling)

Lead and Copper Sampling

- This data is not uploaded in the same way as other chemical and radiological sample results
- Sample summaries manually uploaded by County staff in many cases
- Next Sampling Due Dates- manually entered Lead and Copper monitoring periods

Links

PS Code Transition

Water System Details

Water System Facilities

Monitoring Schedules

Monitoring Results

Monitoring Results By Analyte

Lead And Copper Sampling

- Summaries
- Next Sampling Due Dates
- All Lead Sampling Results
- All Copper Sampling Results

Violations/Enforcement Actions

Site Visits

Consumer Confidence Reports

Lead Service Line Documents

►PS Code Transition

- Numbering system change
- Provides more specific identifying information
- Not yet implemented, lab will be primarily working with this data

Water System Sample Points						
Old PS Code	New PS Code \$	Status 💠	Sample Point Name 🔷 💠			
4400631-001	CA4400631_001_001	A	HARMSCO SWTP - EFFLUENT			
4400631-003	CA4400631_003_003	A	WELL 04			
4400631-004	CA4400631_004_004	A	SPRING - SHORT RIDGE			
4400631-005	CA4400631_005_005	A	WELL 1 - STANDBY			
4400631-007	CA4400631_007_007	A	WELL 6			
4400631-008	CA4400631_008_008	A	SPRING - DEER CREEK			
4400631-009	CA4400631_009_009	A	SPRING - KNUTH			
4400631-010	CA4400631_010_010	A	WELL 7			
4400631-011	CA4400631_011_011	A	CLEARWELL DISCHARGE - FLUORIDE BLEND			
4400631-801	CA4400631_DST_801	A	22130 MI*			

Drinking Water Watch Guide

- Guidance document in development by County staff (us!)
- Provides more information and instructions for accessing important sections of the portal

Thank You!